



#### **ORIGINAL ARTICLE**

### A Preliminary Assessment of the Caves and Bats in Kaligandaki Canyon, Western, Nepal

Basant Sharma<sup>1,2,\*</sup>, Anoj Subedi<sup>3</sup>, Sanjeev Baniya<sup>1</sup>, Prashant Ghimire<sup>2</sup>, Bhuwan Singh Bist<sup>4</sup>, Bir Bahadur Khanal Chhetri<sup>5</sup>, Pushpa Raj Acharya<sup>1, 6</sup>

<sup>1</sup>Nepal Bats Research and Conservation Union, Batulechour-16, Pokhara, Kaski, Nepal.

<sup>2</sup> Faculty of Science Health and Technology, Nepal Open University, Manbhawan, Lalitpur, Nepal.

<sup>3</sup> Forest Research Institute, University of Quebec in Abitibi-Témiscamingue(UQAT), 341 Main North, Amos, Qc, Canada, J9T2L8.

<sup>4</sup> Tribhuvan University, School of Forestry and Natural Resource Management, Dean Office, Kritipur, Nepal.

<sup>5</sup> Tribhuvan University, Institute of Forestry, Hariyokharka-15, Pokhara, Kaski Nepal.

#### ABSTRACT

By virtue of geology, Nepal harbours hundreds of caves and provides potential habitat for a large variety of bats. However, limited studies have focused on cave dwelling bat species in Nepal. Our study along the Kaligandaki canyon - the deepest gorge in the world - aimed to explore it's caves, examine cave inhabiting bat species, and to identify any major prevailing threats to the cave fauna. Roost count surveys, evening emergence counts, harp trap and mist nets were used to assess bats using caves. Out of 20 caves, bat populations were recorded in 13, with guano evident in two additional caves. This included records of a total of 12 species across all studied caves. Cave tourism was observed to be a major threat to bats and the cave environment. Therefore, we recommend the regulation of cave tourism and a halt to tourism-related development in and around these caves.

<sup>6</sup> Central Campus of Science and Technology, Faculty of Science, Mid-western University, Birendranagar-5, Surkhet, Nepal.

\*Corresponding author: b.s.sharma237@gmail.com

DOI: https://doi.org/10.14709/BarbJ.13.1.2020.13

Keywords: Bats, caves, cave tourism, Kaligandaki canyon, roosting behaviour

received: February, 14th 2019 accepted: July, 24th 2020

# INTRODUCTION

Caves are large natural holes in rock faces, hillsides or underground voids (Culver & Pipan 2009). They provide habitat for a large variety of highly-specialized invertebrates as well as a number of vertebrates, including bats (Kunz 1982). Caves are characterized by the absence of light, nearly stable year-round temperatures and high relative humidity which provides favourable habitat conditions for a diverse array of fauna (Schilthuizen et al. 2005).

Natural caves and other man-made underground sites, such as tunnels and mines, are key roost sites essential for the survival of a large variety of bats (Mickleburgh et al. 2002, Furey & Racey 2016). The presence of bats inside a cave depends on the cave's physical and microclimatic conditions and colony size can vary from a few individuals to millions (Kłys & Wołoszyn 2010, Furey & Racey 2016). A large colony of bats can also remarkably alter the cave ecosystem by modifying microclimatic conditions and providing guano; an essential food source for many invertebrates and energy supply in resource-scarce cave environments (Romero 2009, Ladle et al. 2012). Caves provide bats with shelter, as protection from adverse weather conditions as well as from

predators, and an important site for hibernation, mating, breeding and pup rearing (Ortega & Maldonado 2006, Furey & Racey 2016). Overall, cave dwelling bats spend over half of their lives inside the caves (Kunz & Fenton 2003). Considering their significance for bats and their relative scarcity in the landscape, it is critical to understand the bat species composition, population dynamics and possible threats for individual caves to develop an appropriate bat and cave friendly conservation plan (Graham 1988).

Of the 26 mammalian orders, "Chiroptera" consists of over 1400 species of bats worldwide (Simmons & Cirranello 2020), of which 142 species are known from South Asia (Srinivasulu et al. 2020). The latest checklists include 53 species of bats from highly diversified landscapes of Nepal (Acharya et al. 2010, Thapa 2010). However, due to lack of specific information on the only record of *Sphaerias blanfordi* Thomas, 1891, the erroneous location of *Myotis siligorensis* Horsfield, 1855 and a lack of taxonomic details on *Rhinolophus subbadius* Blyth, 1844, the occurrence of these three species are debated (Csorba et al. 2003, Pearch 2011, Thapa 2014). Further, *Scotozous dormeri* Dobson, 1875 and *Tylonycteris fulvida* Peters, 1872 were recorded for the first time in Nepal (Thapa et al. 2012, Sharma et al. 2019). A recent revision of specimens of Philetor brachyopterus Temminck, 1840 from Nepal has reassigned these specimens to Hypsugo joffrei Thomas, 1915 (Saikia et al. 2017) but it was again revised to poorly known species Mirostrellus joffrei Thomas, 1915 (Görföl et al. 2020). All these findings add up a total of 52 confirmed bat species occurring in Nepal. Additionally, Thapa (2018) mentioned the first record of Myotis frater Allen, 1923, Nyctalus aviator Thomas, 1911 and Cynopterus brachyotis Muller, 1838 from Nepal however, due to the unpublished nature of the report, these species are not currently included in the Nepalese bat checklist. Of these 52 species, two species are categorized as critically endangered, one as endangered, two as vulnerable, four as near threatened, 24 as least concern and 17 as data deficient in the National Red List (Jnawali et al. 2011) excluding S. dormeri and T. fulvida which needs further assessments. Nepal also holds record of only endemic species Myotis csorbai Topal, 1997 and Myotis sicarius Thomas, 1915, which is endemic to South Asia (Molur & Srinivasulu 2008, Srinivasulu et al. 2010, Jnawali et al. 2011, Csorba & Thapa 2016).

Due to several geological processes; mainly deformation of naturally rich limestone, a major component of the caves (Culver & Pipan 2009, Toomey 2009, Furey & Racey 2016), in the Himalaya (Dhital 2015), Nepal harbors hundreds of caves and possibly provides suitable habitat for a large variety of bats; however, only a few studies were conducted on cave dwelling bats of the country. Several caves in Kathmandu valley (Chobhar cave, Godawari cave and Nagarjun cave), eastern Nepal (Haleshi cave, Basaha cave, Bhairav cave, Paame cave and Dungdela cave) (Thapa 2012, 2018), Pokhara valley (Bat cave, Mahendra cave, Gupteshore cave, Sita cave, Birendra cave, Putali cave, Crazy cave, Peace cave and Buddha cave), Sangya (Kailash cave) and Tanahu (Siddha cave) (Bates & Harrison 1997, Csorba et al. 1999, Acharya 2006, Adhikari 2008) were previously studied but most caves in other parts of the country, especially in the western regions of Nepal, are yet to be explored biospeliologically. These previous studies provided partial baseline distribution data on several of Nepal's cave dwelling bat species, e.g. Hipposideros armiger Hodgson, 1835, Hipposideros cineraceus Blyth, 1853, Hipposideros pomona Andersen, 1918, Rhinolophus affinis Horsfield, 1823, Rhinolophus pearsonii Horsfield, 1851, Rhinolophus sinicus Anderson, 1905, Rhinolophus ferrumequinum Schreber, 1774, Rhinolophus macrotis Blyth, 1844, Rhinolophus pusillus Temminck, 1834, Miniopterus fuliginosus Hodgson, 1835, M. csorbai Topal, 1997, Lyroderma lyra Geoffroy, 1810, Rousettus leschenaultii Desmarest, 1820 and Eonycteris spelaea Dobson, 1871 (Sharma et al. 2018a), however the country still lacks a complete checklist of caves and their relative bat species composition. Although a few conservation attempts have been made for the tree roosting bat, Pteropus giganteus Brunnich, 1782 (Acharya 2015, Neupane et al. 2016, Manandhar et al. 2018, Sharma et al. 2018b, Katuwal et al. 2019), only a handful of information is available on cave bat species and they are omitted from conservation efforts.

Not much is known for the bats and caves of the Kaligandaki canyon except for occasional reports from Hodgson (1835), Suwal & Verheugt (1995), Bates & Harrison (1997), Shrestha (1997) and Csorba et al. (1999). Even though

these studies documented the presence of a few bat species e.g. *H. armiger, R. affinis, R. leschenaultii, P. giganteus,* and *Plecotus* sp. E. Geoffroy, 1818 from the Kaligandaki canyon, there is little documentation of cave specific studies. This paper presents the first targeted assessment of the status of caves and their bat species composition in the Kaligandaki landscape.

## MATERIALS AND METHODS

#### Study area

The Kaligandaki canyon (28°42'24"N, 83°38'43"E) separates the major peaks of Dhaulagiri on the West and Annapurna on the East of Himalayan range (Carosi et al. 2014). These two peaks are above 8000 m in elevation and standing in the opposite direction creates the deepest gorge in the world (Carosi et al. 2014). The Kaligandaki river (nearly 630 km in length) flows north to south through districts from upper Mustang to Myagdi, Baglung, and Parbat (Fig. 1) and terminates in Devghat, Chitwan district forming the Narayani river. The study was conducted along the Kaligandaki river elevating from 800-2800 m a.s.l. and covering approximately 90 km distance from Kushma, Parbat district (28° 14' 0"N, 83° 41'0"E) to Jomsom, Mustang district (28°47'0"N, 83°43'50"E). The upper region (2100 m and above) of the study site i.e. Ghasa to Jomsom lies within the Annapurna Conservation Area (ACA) in Mustang district whereas the lower region (2100 m and below) i.e. Ghasa to Kushma lie within Myagdi, Baglung and Parbat districts of Western Nepal (Fig. 1). The climate of the upper region is temperate and sub-alpine; desiccated by strong winds and high solar radiation, the maximum temperature reaches up to 23°C in June and a minimum of -2.5°C in January (MOAD 2018). The climate of the lower region is sub-tropical and temperate; the maximum temperature reaches up to 30°C in July and a minimum of 8°C in January (MOAD 2018). Vegetation is dominated by Pinus wallichiana, Thuja sp., and Juglans regia in the higher elevations while, in the lower areas, it is dominated by Dalbergia sissoo, Diploknema butyraceae, Pinus roxburgii, Toona ciliata, Alnus nepalensis, Shorea robusta, Ficus bengalensis, Ficus cunia and Dendrocalamus sp.

#### **Preliminary field visits**

Preliminary field visits were made from September to October of 2017 at seven survey stations i.e. Kushma, Baglung, Galeshore, Tatopani, Ghasha, Khobang and Jomsom, separated by an approximate distance of 13 to 15 km. Two to three days were spent on each station, consulting with local people to identify potential cave roosts. Accessible caves were checked for direct evidence of bat presence (sightings, guano) whereas inaccessible caves were monitored via evening emergence counts. The geographical location of each cave was marked using Garmin E-Trex 10 GPS and plotted using QGIS 3.12.2 (QGIS Development Team 2020). Cave length was measured using 30m length measuring tape and for partially accessible caves, length was measured only to the access point for humans. Due to a lack of equipment for measuring height, the ocular method was used to estimate the maximum ceiling height of the caves.

Basant Sharma, Anoj Subedi, Sanjeev Baniya, Prashant Ghimire, Bhuwan Singh Bist, Bir Bahadur Khanal Chhetri, Pushpa Raj Acharya

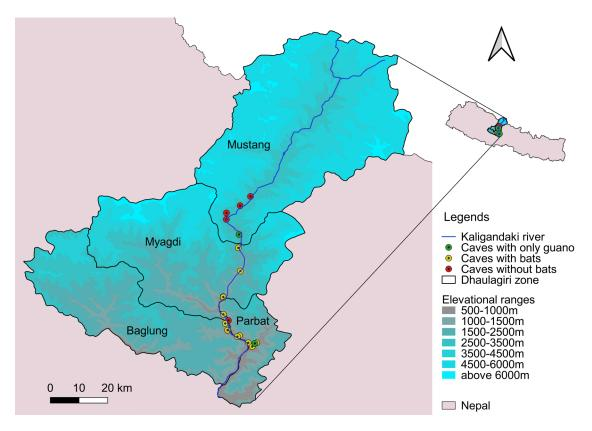


Fig. 1 - Distribution map of the caves of Kaligandaki canyon.

#### **Roost count survey**

A roost count survey was conducted in all accessible caves. Colony size was estimated using a tally counter through the direct count method in small colonies whilst the photography counting method was employed to estimate colony size for dense colonies of bats (Kunz et al. 1996). Photographs of roosting chambers were taken using Canon EOS 750D with Tamron 18-400 mm zoom lens covering the whole area. The close up photographs of bats were also taken to identify the species.

#### **Evening emergence count**

Evening emergence counts were conducted in both partially accessible and inaccessible bat roosting caves 30 minutes after the sunset during emergence time (6:20 PM) and ended after bat emergence ceased. The total number of bats exiting and re-entering the cave was counted using tally counters and the actual count was determined by subtracting re-entering bats over exiting (Kunz et al. 1996).

#### **Trapping surveys**

Bat trapping surveys were conducted in October 2017 and April 2018. Trapping surveys were only conducted at eight caves during October 2017. Of these, capture effort was consistent across five of these caves; Alpeshore, Gupteshore, Laleshore, Parbati and Pauwa cave (Table 1), which were surveyed twice (again in April 2018) to record any change in bats diversity whereas, remaining three were only surveyed in October 2017. In both survey periods, a four bank of harp trap and two mist nets (height 2.6 m, length 4 m and 6 m, and 38 mm mesh) were used to capture the bats in front of the cave entrances. Depending on the cave entrance, different traps were deployed. The harp trap was set on predominantly flat surfaces at the cave entrance whilst mist nets were set on uneven surfaces at about 0.5 m above the ground level. Both the harp trap and mist nets were left open for three hours between 6:00 PM to 9:00 PM. During peak emergence time, bats were released as soon as possible otherwise, checked in every 10 minutes to minimise distress.

The morphometric measurements of captured bats were taken using a dial caliper (0.01 mm accuracy) following Bates & Harrison (1997) and Acharya et al. (2010). The measurements included head and body length (HB), forearm length (FA), ear length (EL), hindfoot length (HF), tibia length (TIB), tail length (TL), etc. The key distinguishing feature of each species was noted. The body weight was measured using Pesola spring balance (0.1 gm accuracy). Bats were released after being photographed for reference. No voucher specimens were collected during this study. Bats species were identified by comparing close up photographs and morphometric measurements with reference literature (Bates & Harrison 1997, Acharya et al. 2010, Srinivasulu et al. 2010).

#### **Threats documentation**

Threats to the caves were identified through direct observation during the cave visits. Anthropogenic activities in and around the caves such as, religious and construction activities, infrastructures development, pollution, etc. were noted.

#### Data analysis

The captured effort was calculated by multiplying total

A Preliminary Assessment of the Caves and Bats in Kaligandaki Canyon, Western, Nepal

Table 1 - Capture effort applied in eight caves of	the Kaligandaki canyon. Night survey	represents October 2017 (and April 2018).

Caves	Number mist net used	Number harp trap used	Trapping hour	Night survey	Capture effort (m <sup>2</sup> nh)
Laleshore	2	1	3	1(1)	181.92
Gupteshore	2	1	3	1(1)	181.92
Alpeshore	2	1	3	1(1)	181.92
Parbati	2	1	3	1(1)	181.92
Pauwa	2	1	3	1(1)	181.92
Army Barek	2	0	3	1	78
Tara	2	0	3	1	78
Siddha	0	1	3	1	12.96

netted area (m<sup>2</sup>) by total netted hour (nh). Range, mean and standard deviation values of each morphometric measurements were calculated. Shannon-Weaver diversity index,  $H'=-\sum(i=1)^k \text{ [[pi logpi]]}$ , where, H'= the diversity index, pi = the relative abundance (S/N), S=the number of individuals for each species, and N=total number of individuals (Shannon & Weaver 1949), was used to compare the diversity between the caves. To understand the relationship between bat species richness and cave's physical factors (number of entrances, length of the cave, number of chambers, and maximum ceiling height and elevation), a Pearson correlation coefficient was calculated. No microclimatic variables were considered.

## RESULTS

In total, 20 caves were identified of which Gupteshore cave of Parbat district is located in the lowest elevation (810 m) while the Mamti cave of Mustang district is at the highest elevation (2681 m; Table 2). Bat populations were recorded in 13 caves from sightings, and guano was detected in two additional caves whilst no evidence of bats was found in the remaining five caves (Table 2). Most of the caves with bat records (8/13) contained a single bat species with colony size <200, and were located at an elevational range of 831-2016 m (Table 2). Five caves contained multiple bat species with colony sizes >200, and were located from 810- 1267 m (Table 2). Caves with no bat sighting were present from 814-2681 m elevational range (Table 2). Bats inhabiting caves were found to occur mostly in forest habitat (5/13) followed by agro-forest land (4/13) and pasture (2/13) whereas, only one such cave was found in agriculture and one in an urbanized area (Table 2). Most of the bat caves were partially accessible (6/13), followed by accessible (4/13), whereas three caves were found to be inaccessible (Table 2). The highest numbers of entrances were found in Parbati cave (four entrances) which was the most speciesrich cave (seven species), followed by Alpeshore (six species) which was also the longest (750 m), most chambered (ten) and tallest (50 m) cave (Table 2) and reported the largest number of bats (3012 individuals), followed by Gupteshore cave (1560; Table 2). Water sources were present in only four caves of which Gupteshore and Alpeshore had permanent water flow throughout the year, Laleshore and Parbati had seasonal water flow (only in rainy season) whilst the remaining caves were devoid of water sources (Table 2).

During our repeat survey periods of 5 major cave systems, a total of 259 individuals of bats comprising 5 families, 7 genera and 12 species were captured (Table 3). Most species of bats were recorded from Family Rhinolophidae (4), followed by Hipposideridae (3) (Table 3, Fig. 2). The morphometric measurements and key feature of captured bats are provided in Table 4. H. armiger was the most captured bat (34.4%), which was also recorded in 9/13 of the bat inhabited caves, followed by R. affinis (18.53%), which was found in 5/13 of the bat inhabited caves (Table 3 & 4, Fig. 3). H. pomona, R. luctus and R. macrotis were only captured once (Table 3, Fig. 3). The majority of the species were insectivorous except for two fruit bats; R. leschenaultii, which was recorded in Alpeshore and Tara cave, and C. sphinx, which was recorded only in Parbati cave (Table 4, Fig. 3). H. pomona, L. lyra, and R. macrotis were restricted to only one cave, H. cineraceus, R. luctus and R. pusillus to two caves whereas M. fuliginosus to three caves (Table 4, Fig. 3). An unidentified cave Myotis sp. (FA=35.5 mm, TIB=15 mm, HF=6.5, TL=33.3 mm, HB=44.2 mm, and BW=4 gm) was recorded in Alpeshore and Parbati cave during both survey periods (Table 3 & 4, Fig. 3).

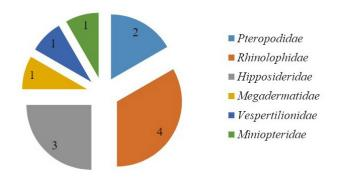
During the roost count survey in multi-species caves, H. armiger, R. leschenaultii and C. sphinx were observed to roost nearby the entrances (10-50 m away from the entrance point) and on high ceilings (10-30 m above from the cave surface). Other species, e.g. H. cineraceous, R. affinis, R. pusillus and Myotis sp., were observed to occupy the cave spaces distant from the entrances (70-300 m away from the entrance point), narrow tunnels and relatively low chambers (4-6 m above from the cave surface), although the height of which were inaccessible to humans. Colonies of H. armiger and H. cineraceous were scattered creating space between each individual whilst R. affinis and R. pusillus were observed as either solitary or forming several small clusters (5-15 individuals). Colonies of R. leschenaultii were dense and noisy whilst C. sphinx was silent and observed as either solitary or forming several small clusters (2-15 individuals). Although *M. fuliginosus* was third most captured bat (Table 3), their colonies were not recorded during the roost count surveys. The Myotis sp. was observed roosting solitary.

Table 2 - Caves found along the Kaligandaki canyon from Kushma to Jomsom. For partially accessible caves, cave length is provided to the access point from their entrance. Colony size represents roost counts (and evening emergence count). Other cave feature information includes number of cave chambers, estimated height of the tallest point of the cave ceiling, and associated cave habitat. "na" means not available' information.

Caves name & district	GPS locations	Elevation (a.s.l) (m)	Cave length (m)	No. of entrances	Colony size	Species richness	Human accessibility	Other cave features
Laleshore cave 1, Chuwa-Parbat district	83.704N, 28.227E	824	06	2	224 (300)	2	Incomplete	Two chambered, ceiling ca. 20m tall, located at agro farms, water flow during rainy season
Laleshore cave 2, Chuwa-Parbat district	83.698N, 28.225E	814	06	1	na	Guano only	Incomplete	Single chambered, ceiling ca. 5m tall, located at roadside
<b>Gupteshore cave</b> , Kushma-Parbat district	83.674N, 28.227E	810	150	7	343 (1560)	Ω	Incomplete	Five chambered, ceiling ca. 40m, located at steep pastures, water flow throughout the year
<b>Milanchowk cave</b> , Milanchowk- Parbat district	83.586N, 28.328E	831	16	1	13	1	Complete	Single chambered, ceiling ca. 4m tall, located at urban area
<b>Alpeshore cave,</b> Kushma-Parbat district	83.688N, 28.214E	818	750	2	551 (3012)	9	Incomplete	Ten chambered, ceiling ca. 50m tall, located at agro-forest land, water flow throughout the year
<b>Parbati cave</b> , Pang- Parbat district	83.643N, 28.253E	846	210	4	87 (1210)	7	Incomplete	Single chambered, ceiling ca. 35m tall., located at pastureland, water flow during rainy season
Pipale odar, Pang- Parbat District	83.636N, 28.249E	826	22	Ч	3 (9)	1	Incomplete	Single chambered, ceiling ca. 8m tall, located at forest habitat
<b>Chamere kuna</b> , Lasti – Parbat district	83.604N, 28.306E	897	12	2	na	na	Complete	Single chambered, ceiling ca. 12m tall, located at forest habitat
Army barek cave, Baglung district	83.601N, 28.271E	846	na	1	116	1	Inaccessible	Inaccessible due to tough terrain, located in forest habitat
Aadheri cave, Kudule- Baglung district	83.593N, 28.295E	855	23	2	3 (18)	1	Incomplete	Single chambered, ceiling ca. 5m tall, located at forest habitat
<b>Pauwa cave</b> , Ranipauwa-Myagdi district	83.586N, 28.390E	1267	вц	7	256	m	Inaccessible	Inaccessible due to small entrance opening, located at agro-forest land
Malluwa odar, Chamere-Myagdi district	83.586N, 28.389E	1211	18	2	88	1	Complete	Single chambered, ceiling ca. 12m tall, located at forest habitat
<b>Tara cave</b> , Ranipauwa-Myagdi district	83.585N, 28.386E	1189	46	2	80	1	Complete	Single chambered, ceiling ca. 25m tall, located at forest habitat

Basant Sharma, Anoj Subedi, Sanjeev Baniya, Prashant Ghimire, Bhuwan Singh Bist, Bir Bahadur Khanal Chhetri, Pushpa Raj Acharya

Siddha cave, Pokhare Bazar, Myagdi district	83.646N, 28.480E	1273	na	1	8	1	Inaccessible	Inaccessible due to small entrance opening, located at agro-forest land
Kopchepani cave – Myagdi district	83.640N, 28.563E	2016	15	1	σ	T	Complete	Single chambered, ceiling ca. 8m tall, located at agro-forest land
<b>Ghasha odar</b> , Ghasha-Mustang district	83.642N, 28.610E	2125	16	2	па	Guano only	Complete	Single chambered, ceiling ca. 3m tall, located at forest habitat
Kokethani cave –Kokethani- Mustang district	83.598N, 28.664E	2561	па	1	па	па	Inaccessible	Inaccessible due to tough terrain, located at forest habitat
Boksikhola cave, Mustang district	83.597N, 28.686E	2577	9	1	па	па	Complete	Single chambered, located at forest habitat
<b>Tukuche cave</b> , Tukuche-Mustang district	83.646N, 28.712E	2589	20	1	na	na	Complete	Single chambered, located at urbanized area
Mamti cave, Marpha-Mustang district	83.682N, 28.745E	2681	4	1	na	na	Complete	Single chambered, located at urbanized area
Species/Caves	SS	Gupteshore	Alpeshore	Parbati	Laleshore	Pauwa	Total Re	Relative abundance (%)
R. leschenaulti	ltii	na	6 (8)	na	na	na	14	5.4
C. sphinx		na	na	8 (3)	na	na	11	4.2
H. armiger		16 (12)	4 (3)	15 (14)	12 (13)	na	89	34.4
H. cineraceus	10	8 (5)	na	na	na	3 (6)	22	8.5
Н. ротопа		na	na	na	na	1 (0)	1	0.4
L. Iyra		na	na	na	na	5 (8)	13	5.0
M. fuliginosus	S	6 (4)	4 (5)	6 (7)	na	na	32	12.4
<i>Myotis</i> sp.		na	3 (1)	2 (1)	na	na	7	2.7
R. affinis		10 (7)	5 (7)	8 (9)	4 (8)	na	58	22.4
R. luctus		na	na	1 (0)	na	na	1	0.4
R. macrotis		na	1 (0)	na	na	na	1	0.4
R. pusillus		3 (6)	na	1 (0)	na	na	10	3.8
Total		43 (34)	23 (24)	41 (34)	16 (21)	9 (14)	259	100
Diversity (H')		1.48 (1.53)	1.69 (1.44)	1.61 (1.36)	0.56 (0.66)	0.93 (0.98)		
Average diversity	rsity	1.50	1.56	1.48	0.61	0.80		





**Fig. 2** - Composition of cave bat species richness in respective families in the Kaligandaki canyon recorded during October 2017 to April 2018.

**Fig. 4** - Threats observed in caves of the Kaligandaki canyon during cave visit on October 2017, installed electrical system (red circle), cemented roadway (red arrow) and constructed temple (yellow arrow) inside Gupteshore cave.



**Fig. 3** - Bats of the Kaligandaki canyon, family *Hipposideridae*: 1. *H. armiger*, 2. *H. Pomona*, and 3. *H. cineraceus*, family *Rhinolophidae*: 4. *R. luctus*, 5. *R. macrotis*, 6. *R. pusillus*, and 7. *R. affinis*, family *Pteropodoidae*: 8. *C. sphinx* and 9. *R. leschenaultii*, family *Megadermatidae*: 10. *L. lyra*, family *Miniopteridae*: 11. *M. fuligenosus*, and family *Vespertilionoidae*: 12. *Myotis* sp., 13. *N. noctula*, 14. *T. fulvida*, and 15. *Pipistrellus* sp.

**Table 4** - Bat species recorded on the caves of Kaligandaki canyon with their general morphometric measurements; value of body weights (BW), head-body (HB) and forearm length (FA). N represents number of individuals of each species measured, "r" as range value, "m" as average value and "sd" as standard deviation value of each measurement. Remarks include the key taxonomic feature of the species.

				Morp	Morphometric measurements	ements	
Bat species	Family	Koost caves identified by trapping and roost survey	z	BW (gm) r:m:sd	HB (mm) r:m:sd	FA (mm) r:m:sd	Remarks
R. leschenaultii	Pteropodidae	Alpeshore, Tara	Ŋ	14:56:3.5	14.1:122.5:3.5	5.9:77.3: 1.5	Absence of claw on 2 <sup>nd</sup> digit
C. sphinx	Pteropodidae	Parbati	6	10:49:2.5	8.8:96.1:2.2	13:69.4:3.3	Presence of ear margin on both sides
H. armiger	Hipposideridae	Laleshore, Gupteshore, Alpeshore, Parbati, Milanchowk, Army barek, Maluwa, Siddha, Kopchepaani	Ω	11:54:2.3	8.2:94.6:2.1	7.3:90.4:1.8	Presence of 4 supplementary nose-leaflets.
H. cineraceus	Hipposideridae	Gupteshore, Pauwa	Ŋ	0:4:0	3.8:36.8:0.9	4.6:35.4:1.2	Size of noseleaf <5mm
H. pomona	Hipposideridae	Pauwa	-	0:8:0	0:48.2:0	0:38.6:0	Size of noseleaf >5mm
L. lyra	Megadermatidae	Pauwa	4	5:43:1.3	8.9:73.3:2.2	15.6:59.5:3.9	Noseleaf tall, >10mm
M. fuliginosus	Miniopteridae	Gupteshore, Alpeshore, Parbati	ъ	3:20:0.8	5.1:54.2:1.3	6.6:46.5:1.7	2 <sup>nd</sup> phalanx of 3 <sup>rd</sup> finger is 3 times longer than 1 <sup>st</sup> finger
<i>Myotis</i> sp.	Vespertilionoidae	Alpeshore, Parbati	2	0:4:0	0.9:44.2:0.2	0.9:35.5:0.2	Interfemoral membrane attached to toes, hindfoot=6.5mm
R. affinis	Rhinolophidae	Laleshore, Gupteshore, Alpeshore, Parbati, Aadheri	Ω	3:18:0.8	5.6:52.6:1.4	4.6:51.9:1.2	Short ear, Broad horseshoe
R. luctus	Rhinolophidae	Parbati, Pipale	H	0:56:0	0:73.4:0	0:74.5:0	Presence of basal lappets on either side of the sella.
R. macrotis	Rhinolophidae	Alpeshore	1	0:16:0	0:44.6:0	0:42.8:0	Large ear, ear length=22.5mm
R. pusillus	Rhinolophidae	Gupteshore, Parbati	m	1:6:0.3	3:37.8:0.8	2.6:36.8:0.7	Triangular shape sella

 Table 5
 Pearson correlation coefficient calculated between species richness and cave's physical characteristics among bats inhabited caves recorded along Kaligandaki canyon.

	Cave's physical characteristics	Sample size (n)	Correlation coefficient (r)
	Number of cave entrances	13	+0.76
Species	Elevation	13	-0.32
richness vs	Cave length	10	+0.70
	Number of cave chambers	10	+0.81
	Maximum ceiling height	10	+0.85



**Fig. 5** - Temple construction for religious purpose in Parbati cave observed during the cave visit on April 2018.



**Fig. 6** - Colony of *C. sphinx* using cave as a roosting site in Parbati cave.

During October 2017 species diversity was high in Alpeshore (1.69), followed by Parbati cave (1.61) whereas, during April 2018, diversity was high in Gupteshore (1.53) followed by Alpeshore cave (1.44) (Table 3). Overall mean diversity was highest in Alpeshore followed by Gupteshore whilst diversity was lowest in Laleshore cave (Table 3). The number of cave entrances, cave length, the number of cave chambers and the maximum ceiling height of the caves were found to be positively correlated with species richness, whereas elevation was negatively correlated (Table 5).

Cave tourism was observed as the main threat to the caves in Kaligandaki canyon. Gupteshore cave has been used as a religious shrine for over 30 years and receives >10,000 visitors annually (as per cave management committee). Religious activities such as daily worship with the use of incense sticks and bells (particularly during bat emergence time), as well as the spreading of Hordeum sp. seeds inside the cave was observed. A more recent trend promoting caves as tourist sites was also observed. Alpeshore and Laleshore cave are cave visit sites recommended by the municipality. Parbati cave is also undergoing construction which aims to facilitate tourism in near future. Major threats observed at Gupteshore cave include road construction, temple construction, cementing of surfaces, the installation of electrical systems, unregulated cave visits and pollution (Fig. 4). Likewise, road construction, temple construction, pollution and fire ignition were observed in Parbati cave (Fig. 5). Laleshore cave was threatened by electrical systems and pollution. Although electrical systems have been installed in Alpeshore cave to promote cave visits, the system was not in working condition and this cave suffered the fewest disturbances from tourism compared to the previously listed study caves. The remaining caves in the Kaligandaki canyons were not found to be at risk from such anthropogenic pressures at the time of this study.

# DISCUSSION

The surveyed segment represented only 14.3% of the Kaligandaki river system. Twenty caves with 12 bat species richness were the firsthand reports from the Kaligandaki canyon. Four cave systems namely Alpeshore, Gupteshore, Parbati, and Laleshore represented the significant bat roosts owning multiple chambers and entrances, long with tall ceiling and presence either seasonal or permanent water drainage throughout the year. Cave bat species richness is dependent upon several factors, such as a cave's structural and microclimatic characteristics (Avila-Flores & Medellín 2004, López-González & Torres-Morales 2004, Furey & Racey 2016). Our study showed caves which were long, possessed high ceilings, with multiple chambers and entrances, and the presence of water sources possessed higher bat diversity and population sizes which supports previous findings (Brunet & Medellín 2001, Quibod et al. 2019). On the contrary, caves which lacked these properties only supported individual species with small colony sizes or no bats. Our study also showed elevation was an important environmental variable. Caves which supported the highest diversity of population sizes occurred below 1300 m, whereas no bats were found in caves above 2100 m. This finding corroborates with Piksa et al. (2013), which recorded higher species A Preliminary Assessment of the Caves and Bats in Kaligandaki Canyon, Western, Nepal

Table 6 - Number of bats captured from other sites; remaining caves (Army barek, Tara and Siddha), fruiting areas, bamboo patches, forest edges and agriculture lands of the Kaligandaki canyon.

Species	Captured habitat	Numbers
R. leschenaultii	Tara cave and fruiting areas	12
C. sphinx	Fruiting areas	6
H. armiger	Army barek, Siddha cave and forest edges	5
R. affinis	Forest edges and agriculture lands	2
N. noctula	Forest edges	1
<i>Pipistrellus</i> sp.	Bamboo patches and agriculture lands	7
T. fulvida	Bamboo patches	1
Гotal		34

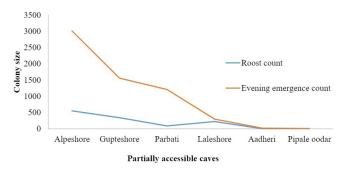
richness in mid-elevations (1100-1400 m) which gradually decreased at both the higher and lower elevations. The higher elevational region of Kaligandaki canyon is covered with tall rocky mountains, tough terrain and deserted lands which narrowed our cave exploration effort to areas of the landscape that were accessible which could account for the low abundance of bat caves at high elevation. As bat species richness is known to gradually decreases with increased elevation (Graham 1990, Reardon & Schoeman 2017), it is unclear whether highly diversified bats caves in Kaligandaki landscape are also distributed between 800-1300 m or if wider survey efforts are required.

This study presents the first record of *C. sphinx, R. pusillus, R. macrotis, R. luctus, H. cineraceus, H. pomona, L. lyra, M. fuliginosus,* and *Myotis* sp. and re-record of *H. armiger, R. affinis* and *R. leschenaultii* from the Kaligandaki canyon. This study also presents the second record of *H. pomona* (previously recorded from Mahendra cave, Pokhara) from Nepal, and the first record of *R. luctus* from western Nepal (previously recorded from eastern to central Nepal; Baniya et al. 2019). *C. sphinx* is a tent-making bat species and is generally found roosting on the underside midrib of leaves of *Musa* sp., *Arecaceae* sp., *Areca catechu* and *Schima walichii* (Acharya et al. 2010). Interestingly, it was recorded roosting in Parbati cave (Fig. 6) which is the first report of the species using cave as a roosting site from Nepal.

*H. armiger* and *R. affinis* were the most captured bats and found to occur in most of the bat inhabited caves. Both are the most common and most widespread cave dwelling bat species throughout the country (Bates & Harrison 1997, Csorba et al. 1999, Acharya 2010, Acharya et al. 2010) which may account for their occurrence in most of the caves and high relative abundances during our study period. This also indicates that the habitat across Kaligandaki canyon is most probably more suitable to them. *R. luctus* is solitary and is known to roost in; old houses, tree cavities, tunnel, mines, holes and caves (Csorba et al. 2003). Perhaps due to its lone roosting behaviour and variety of preferred habitats, it was captured only once from the caves. The limited number of captures for *H. pomona* and *R. macrotis* could be due to our low trapping effort.

Although multiple bat species were recorded in some caves of the Kaligandaki canyon, each species were utilizing different parts of the cave. As their distribution inside the caves varied with the cave's physical and microclimatic properties (Tuttle & Stevenson 1978, Rajasegaran et al. 2018, Barros et al. 2020), species-specific roost selection or preferences might have differentiated their cave utilization. The large-sized bat species of Kaligandaki canyon were observed to roost near to the cave entrances on high ceilings, whilst medium to small-sized bat species were seen to use deeper sections of the cave. This could be due to their flight mechanism; as small-sized cave bats have higher manoeuvre ability than larger species (Riskin et al. 2010, Hedenström & Johansson 2015), or it may be due to anthropogenic disturbances; as smaller sized bats, such as H. cineraceus, are highly sensitive to human disturbances which may compel them to use deeper parts of the cave which are more protected (Biswas et al. 2011) unlike, larger bats, such as H. armiger and R. leschenaultii, which are more adaptive to such disturbances (Kumar et al. 2015, Sharma 2019). For these species, roosting in higher ceilings may be beneficial for avoiding varieties of terrestrial predators (Vonhof & Barclay 1996) or mitigating anthropogenic disturbances from cave visits.

Bats from the family Hipposideridae maintain individual spaces whilst roosting (Ho & Lee 2003), whereas individuals from the Rhinolophidae family form small clusters or use solitary roosts (Lino et al. 2015). R. leschenaultii roosts are generally noisy, dense and their colony size varies from hundreds to thousands of individuals (Bates & Harrison 1997, Bates & Helgen 2008). Similarly, both M. fuliginosus and cave Myotis sp. usually have large colonies (Molur et al. 2002, Kruskop 2016, Benda & Paunović 2019). This reflected roosts found in our study caves, except numbers of R. leschenaultii were less than 100 individuals in Tara cave, no colony of M. fuliginosus was documented and Myotis sp. was observed to roost solitarily. As M. fuliginosus and Myotis sp. were only recorded from partially accessible caves, no colony record in such caves could be due to their limited accessibility; perhaps large colonies of *M. fuliginosus* and Myotis sp. are using deeper parts of the cave than were accessible. The partially accessible caves also showed a high variation in colony size estimates between roost count surveys and evening emergence counts (Fig. 7). This further supports our hypothesis that larger populations of bats are using inaccessible parts of the caves for roosting and to avoid anthropogenic pressures.



**Fig. 7** - Comparison of colony size in partially accessible caves of the kaligandaki canyon calculated through roost count method and evening emergence count on October 2017.

Some species encountered during the survey remained unidentified because of very similar morphological characteristics. The morphological characteristics of Myotis sp. is similar with *M. csorbai* and *M. longipes*. They are morphologically similar and requires for either cranio-dental characteristics or genetic analysis to separate to a species level which was not attempted in this study. *M. longipes* is distributed in Afghanistan, India and was thought to occur in Nepal till 1997 with only recorded location from Kailash cave of Sangya district (Bates & Harrison 1997, Kruskop 2016); however, Topal (1997) described new species M. csorbai and Csorba et al. (1999) collected numerous samples from the same cave which is approximately 30 km away from the study caves. Since then, species was considered as M. csorbai and enlisted as endemic to Nepal (Topal 1997, Csorba et al. 1999, Acharya et al. 2010, Jnawali et al. 2011). As this species is confined in the Himalayan landscape (Bates & Harrison 1997, Csorba & Thapa 2016) and it's distribution ranges overlap with our study caves, it is most likely that unidentified Myotis sp. to be M. csorbai, although needs genetic confirmation.

Species diversity of Gupteshore cave remained comparable both in October 2017 and April 2018 however, the diversity of Alpeshore and Parbati cave decreased in April 2018. This could be due to changes in anthropogenic disturbances as Alpeshore cave was less accessible due to large volume of rainwater inflow in October 2017, and Parbati cave underwent temple construction activities in April 2018. It may also be due to seasonal fluctuations or our limited capture effort as *R. luctus* and *R. pusillus* were not captured from Parbati cave in April 2018 and *R. macrotis* was only captured from Alpeshore cave in October 2017.

Cave tourism is growing in the Nepalese tourism sector. Caves of Pokhara valley (e.g. Bat cave, Mahendra cave and Gupteshore cave) and Siddha cave of Bandipur, Tanahu, caves of Kathmandu valley and Halesi cave of Khotang are widely promoted as attractive tourist destinations (Acharya et al. 2010, Thapa 2012, 2018). After the successful promotion of these caves, many other caves throughout the country are now being promoted for tourist activities. Over 30 species of bats recorded from Nepal are partly or wholly cave dwellers (Acharya et al. 2010) yet there is no obvious guidelines for cave tourism, and many caves are potentially threatened like those of Kaligandaki region. These caves may provide roosting sites to bats for hibernation in winter and breeding in summer and permanent shelter to some species throughout the year. During hibernation and breeding periods, bats are highly sensitive and any human disturbances can be detrimental for their survival (McCraken 1989, Thomas 1995, Kłys & Wołoszyn 2010, Furey & Racey 2016). Infrastructure development around the cave structure, cave modification for tourism and uncontrolled inflow of tourists can cause the rapid degradation of the cave environment. We therefore strongly recommend the management committees for these caves implement batfriendly management actions to ensure the conservation of these fragile cave ecosystem.

This study was focused only along the Kaligandaki river, and there are many areas in Parbat, Baglung, Myagdi and Mustang districts which have the potential to harbour caves supporting bats. Therefore, an extensive survey covering all these areas and across different seasons is needed to understand diversity and seasonal variation in species composition across the caves of Kaligandaki region. As study was confined within the cave habitat, a detailed investigation of the species occurring in the region which includes different habitats should be a priority research area. Our trapping surveys in several habitats across adjacent caves also recorded additional three tree dwelling species including T. fulvida as a new record for the country, nationally data deficient N. noctula and Pipistrellus sp. (Table 6, Fig. 3) (Jnawali et al. 2011, Sharma et al. 2019). If explored entirely, who knows what this landscape holds further. We recommend future studies employ morphometrics, genetics and acoustic methods to fully understand bat diversity in the Kaligandaki landscape.

## ACKNOWLEDGEMENT

We are grateful to the Rufford Foundation, UK for providing precious Rufford Small Grant for Nature Conservation to perform this study. We are thankful to the Department of National Park and Wildlife Conservation and Department of Forest, Nepal for providing research permits to carry out this study. We are thankful to Joe Chun-Chia Huang, Rohit Chakravarty and Sanjan Thapa for species identification. Gabor Csorba, Adria López-Baucells, and Alice C Hughes for their continuous motivation and support. We would like to thank two anonymous reviewers for their comments and suggestions during the peer review process which enhanced the worth of this manuscript. Further, Vandana Subedi and Shristee Panthee for assisting field visit.

# REFERENCES

- ACHARYA, P. R. (2006). Distribution of roosting and survival threats of bat in Pokhara valley with reference to species and population survey at Chamere Gupha. Central Department of Zoology. Kirtipur, Kathmandu, Nepal. Tribhuvan University.
- ACHARYA, P. R. (2010). Bat diversity hot spots and its conservational implication in Kangchenjunga Singalila complex and Makalu region of eastern Himalaya, Nepal. Final report submitted to Critical Ecosystem Partnership Fund, WWF-Nepal. Kathmandu, Nepal, 85 pp.

- ACHARYA, P. R., ADHIKARI, H., DAHAL, S., THAPA, A. & THAPA, S. (2010). Bats of Nepal: a field guide. ed.: Small mammals conservation and research foundation. New Baneshwor, Kathmandu, Nepal, 116 pp.
- ACHARYA, P. R. (2015). Conservation initiatives for fruit bats in Nepal. Rufford foundation, United Kingdom. https:// www.rufford.org/projects/pushpa\_raj\_acharya
- ADHIKARI, H. (2008). Bat species richness and their distribution in Pokhara valley of Nepal. *The Initiation*, 2(1): 43-48. https://doi.org/10.3126/init.v2i1.2522
- AVILA-FLORES, R. & MEDELLÍN, R. A. (2004). Ecological, taxonomic and physiological correlates of cave use by Mexican bats. *Journal of Mammalogy*, 85(4): 675-687. https://doi.org/10.1644/BOS-127
- BANIYA, S., SHARMA, B., KHANAL, C., RAUT, N. & ACHARYA, P. R. (2019). Record of Great Wolly Horseshoe Bat (*Rhinolophus luctus*, Temmick 1834) in western Nepal. *Journal of Bat Research & Conservation*, 12(1): 27-32. https://doi.org/10.14709/Barbj.12.1.2019.04
- BARROS, J. D. S., BERNARD, E. & FERREIRA, R. L. (2020). Ecological preferences of Neotropical cave bats in roost site selection and their implications for conservation. *Basic and Applied Ecology*, 45(1439-1791): 31-41. https://doi.org/10.1016/j.baae.2020.03.007
- BATES, P. J. J. & HARRISON, D. L. (1997). Bats of Indian subcontinent. ed.: Harrison zoological museum publication. Sevenoaks, Kent, United Kingdom, 250 pp.
- BATES, P. & HELGEN, K. (2008). *Rousettus leschenaultii*. The IUCN Red List of Threatened Species 2008: e.T19756A9011055. https://doi.org/10.2305/IUCN. UK.2008.RLTS.T19756A9011055.en
- BENDA, P. & PAUNOVIĆ, M. (2019). *Miniopterus schreibersii*. The IUCN Red List of Threatened Species 2019: e.T81633057A22103918. https://doi.org/10.2305/IUCN. UK.2019-1.RLTS.T81633057A22103918.en
- BISWAS, J., SHROTRIYA, S., RAJPUT, Y. & SASMAL, S. (2011). Impacts of ecotourism on bat habitats in caves of Kanger valley national park, India. *Research journal* of environmental sciences, 5(9): 752-762. https://doi. org/10.3923/rjes.2011.752.762
- BRUNET, A. K. & MEDELLÍN, R. A. (2001). The species-area relationship in bat assemblages of tropical caves. *Journal of Mammalogy*, 82(4): 1114-1122. https://doi.org/10.1644/1545-1542(2001)082%3C1114:TSARIB%3E 2.0.CO;2
- CAROSI, R., GEMIGNANNI, L., GODIN, L., IACCARINO, S., LARSON, K., MONTOMOLI, C. & RAI, S. (2014). A geological journey through the deepest gorge on Earth: the Kali Gandaki valley section, central Nepal. *Journal of the Virtual Explorer*, 47(1441-8142): 32.
- CSORBA, G., KRUSKOP, S. V. & BORISSENKO, A. V. (1999). Recent records of bats (Chiroptera) from Nepal, with remarks on their natural history. *Mammalia*, 63(1): 61-78. https://doi.org/10.1515/mamm.1999.63.1.61

- CSORBA, G., UJHELYI, P. & THOMAS, N. (2003). Horseshoe bats of the world (Chiroptera: Rhinolophidae). ed.: Alana books. Berkshire, United Kingdom, 160 pp.
- CSORBA, G. & THAPA, S. (2016). *Myotis csorbai*. The IUCN Red List of Threatened Species 2016: e.T29420A22070788. https://doi.org/10.2305/IUCN.UK.2016-2.RLTS. T29420A22070788.en
- CULVER, D. C. & PIPAN, T. (2009). The biology of caves and others subterranean habitats. ed.: Oxford University Press. Oxford, United Kingdom, 272 pp.
- DHITAL, M. R. (2015). Geology of the Nepal Himalaya. ed.: Springer, Cham. eBook, 498 pp. https://doi. org/10.1007/978-3-319-02496-7
- FUREY, N. M. & RACEY, P. A. (2016). Conservation ecology of cave Bats. In: Bats in the anthropocene: conservation of bats in a changing world. ed.: Springer, Cham. eBook, p.463-500. https://doi.org/10.1007/978-3-319-25220-9\_15
- GÖRFÖL, T., KRUSKOP, S.V., TU, V.T., ESTÓK, P., SON, N.T. & CSORBA, G. (2020). A new genus of vespertilionid bat: the end of a long journey for Joffre's pipistrelle (Chiroptera: Vespertilionidae). *Journal of Mammalogy*, 101: 331–348. https://doi.org/10.1093/jmammal/gyz202
- GRAHAM, G. L. (1988). Interspecific associations among Peruvian bats at diurnal roosts and roost sites. *Journal* of Mammalogy, 69(4): 711-720. https://doi. org/10.2307/1381626
- GRAHAM, G. L. (1990). Bats versus birds: comparisons among Peruvian volant vertebrate faunas along an elevational gradient. *Journal of Biogeography*, 17(6): 657-668. https://doi.org/10.2307/2845147
- HEDENSTRÖM, A. & JOHANSSON, L. C. (2015). Bat flight: aerodynamics, kinematics and flight morphology. *Journal* of Experimental Biology, 218(5): 653-663. https://doi. org/10.1242/jeb.031203
- HO, Y. -Y. & LEE, L. -L. (2003). Roost Selection by Formosan Leaf-Nosed Bats (*Hipposideros armiger terasensis*). *Zoological Science*, 20(8): 1017-1024. https://doi. org/10.2108/zsj.20.1017
- HODGSON, B. H. (1835). Synopsis of the Vespertilionidae of Nepal. *Journal of Asiatic society of Bengal*, 4: 699-701.
- JNAWALI, S. R., BARAL, H. S., LEE, S., ACHARYA, K. P., UPADHYAY, G. P., PANDEY, M., SHRESTHA, R., JOSHI, D., LAMICHHANE, B. R., GRIFFITHS, J. et al. (2011). Bats. In: The status of Nepal's mammals: The National Red List Series. ed.: Department of National Parks and Wildlife Conservation (DNPWC). Kathmandu, Nepal, p.190-241.
- KATUWAL, H. B., KUSHWAHA, S. & QUAN, R. -C. (2019). Indian flying fox *Pteropus giganteus* is declining in lowland Nepal: need of conservation action. *Journal of Bat Research & Conservation*, 12(1): 60-63. https://doi. org/10.14709/BarbJ.12.1.2019.08

- KŁYS, G. & WOŁOSZYN, B. W. (2010). Ecological aspects of bat hibernacula in temperate climate zone of Central Europe. Travaux du Muséum National d'Histoire Naturelle "Grigore Antipa", 53(1): 489-497. https://doi. org/10.2478/v10191-010-0034-3
- KRUSKOP, S. V. (2016). *Myotis longipes*. The IUCN Red List of Threatened Species 2016: e.T14175A22056206. https://doi.org/10.2305/IUCN.UK.2016-2.RLTS. T14175A22056206.en
- KUMAR, M., SATYA PRIYA, Y., MATHUR, V. & ELANGOVAN, V. (2015). Roost selection and roosting ecology of fulvous fruit bat, *Rousettus leschenaulti* (Pteropodidae). *International Journal of Advanced Biological Research*, 5(1): 62-68.
- KUNZ, T. H. (1982). Roosting ecology of bats. In: Ecology of bats. ed.: Springer. Boston, Massachusetts, United Sates of America, p.1-55. https://doi.org/10.1007/978-1-4613-3421-7\_1
- KUNZ, T. H., THOMAS, D. W., RICHARDS, G. C., TIDEMANN, C. R., PIERSON, E. D. & RACEY, P. A. (1996). Observational techniques for bats. In: Measuring and monitoring biological diversity, standard methods for mammals. ed.: Smithsonian Press. Washington, United States of America, p.105-114.
- KUNZ, T. H. & FENTON, M. B. (2003). Bat Ecology. ed.: University of Chicago press. Chicago, Illinois, United Sates of America, 779 pp.
- LADLE, R. J., FIRMINO, J. V. L., MALHADO, A. C. M. & RODRÍGUEZ-DURÁN, A. (2012). Unexplored diversity and conservation potential of Neotropical hot caves. *Conservation Biology*, 26(6): 978-982. https://doi. org/10.1111/j.1523-1739.2012.01936.x
- LINO, A., FONSECA, C., MENDES, G. & PEREIRA, M. J. R. (2015). Roosting behaviour and phenology of the Lesser horseshoe bat (*Rhinolophus hipposideros*) in a breeding colony in Sintra, Portugal. *Galemys*, 27: 1-12. https://doi. org/10.7325/Galemys.2015.A1
- LÓPEZ-GONZÁLEZ, C. & TORRES-MORALES, L. (2004). Use of abandoned mines by long-eared bats, genus *Corynorhinus* (Chiroptera: Vespertilionidae) in Durango, Mexico. *Journal of Mammalogy*, 85(5): 989-994. https://doi.org/10.1644/BWG-124
- MANANDHAR, S., THAPA, S., SHRESTHA, T. K., JYAKHWO, R., WRIGHT, W. & ARYAL, A. (2018). Population status and diurnal behaviour of the Indian Flying Fox *Pteropus giganteus* (Brünnich, 1782) in Kathmandu Valley, Nepal. *Proc. Zool. Soc.*, 71: 363-375. https://doi. org/10.1007/s12595-017-0219-x
- McCRAKEN, G. F. (1989). Cave conservation: special problems of bats. *NSS Bulletin*, 51(1): 49-51.
- MICKLEBURGH, S. P., HUTSON, A. M. & RACEY, P. A. (2002). A review of the global conservation status of bats. *Oryx*, 36(1): 18-34. https://doi.org/10.1017/S0030605302000054

- MINISTRY OF AGRICULTURAL DEVELOPMENT (MOAD). (2018). District profile Mustang. ed.: Government of Nepal, Ministry of Agricultural Development, Project Management Unit. Singha Durbar, Kathmandu, Nepal, 34 pp.
- MOLUR, S., MARIMUTHU, G., SRINIVASULU, C., MISTRY, S., HUTSON, A. M., BATES, P. J. J., WALKER, S., PADMA PRIYA,
  K. & BINU PRIYA, A. R. (2002). Status of South Asian Chiroptera: Conservation Assessment and Management Plan (C.A.M.P.). ed.: Zoo Outreach Organisation and Conservation Breeding Specialist Group - South Asia in collaboration with Wildlife Information & Liaison Development Society. Coimbatore, India, 317 pp.
- MOLUR, S. & SRINIVASULU, C. (2008). *Myotis sicarius*. The IUCN Red List of Threatened Species 2008: e.T14202A4421591. https://doi.org/10.2305/IUCN. UK.2008.RLTS.T14202A4421591.en
- NEUPANE, K. R., BASNET, K. & KATUWAL, H. B. (2016). Plight of Indian Flying Fox (*Pteropus giganteus*) in lowlands of Eastern Nepal. *World Journal of Zoology*, 11(2): 81-85. https://doi.org/10.5829/idosi.wjz.2016.11.2.10355
- ORTEGA, J. & MALDONADO, J. E. (2006). Female interactions in harem groups of the Jamaican fruit-eating bat, *Artibeus jamaicensis* (Chiroptera: Phyllostomidae). *Acta Chiropteterologica*, 8(2): 485-495. https://doi. org/10.3161/1733-5329(2006)8[485:FIIHGO]2.0.CO;2
- PEARCH, M. J. (2011). A review of the biological diversity and distribution of small mammal taxa in the terrestrial ecoregions and protected areas of Nepal. *Zootaxa*, 3072(1): 1-286. https://doi.org/10.11646/ zootaxa.3072.1
- PIKSA, K., NOWAK, J., ŻMIHORSKI, M. & BOGDANOWICZ, W. (2013). Nonlinear distribution pattern of hibernating bats in caves along an elevational gradient in mountain (Carpathians, Southern Poland). *PLos ONE*, 8(7): e68066. https://doi.org/10.1371/journal.pone.0068066
- QGIS DEVELOPMENT TEAM. (2020). Quantum Geographic Information System 3.12.2. Open Source Geospatial Foundation Project. http://qgis.org
- QUIBOD, MA. N. R., ALVIOLA, P. A., DE GUIA, A. P. O., CUEVAS, V. C., LIT JR., I. L. & PASION, B. O. (2019). Diversity and threats to cave-dwelling bats in a small island in the southern Philippines. *Journal of Asia-Pacific Biodiversity*, 12(4): 481-487. https://doi.org/10.1016/j. japb.2019.06.001
- RAJASEGARAN, P., SHAZALI, N. & KHAN, F. A. A. (2018). Microclimate and physiological effects in the roosts of cave dwelling bats: implications in roost selection and conservation in Sarawak, Malaysian Borneo. *Zoological Science*, 35(6): 521-527.https://doi.org/10.2108/ zs170144
- REARDON, S. & SCHOEMAN, M. C. (2017). Species richness, functional diversity and assemblage structure of insectivorous bats along an elevational gradient in tropical West Africa. *Acta Chiropterologica*, 19(2): 273-285. https://doi.org/10.3161/15081109ACC2017.19.2.005

- RISKIN, D. K., IRIARTE-DÍAZ, J., MIDDLETON, K. M., BREUER, K. S. & SWARTZ, S. M. (2010). The effect of body size on the wing movements of pteropodid bats, with insights into thrust and lift production. *Journal of Experimental Biology*, 213: 4110-4122. https://doi.org/10.1242/ jeb.043091
- ROMERO, A. (2009). Cave biology: life in darkness. ed.: Cambridge University Press. New York, United States of America, 278 pp.
- SAIKIA, U., CSORBA, G. & RUEDI, M. (2017). First records of *Hypsugo joffrei* (Thomas, 1915) and the revision of *Philetor brachypterus* (Temminck, 1840) specimens (Chiroptera: Vespertilionidae) from the Indian Subcontinent. *Revue suisse de zoologie*, 124(1): 83-89. https://doi.org/10.5281/zenodo.322668
- SCHILTHUIZEN, M., CABANBAN, A. S. & HAASE, M. (2005). Possible speciation with gene flow in tropical cave snails. Journal of Zoological Systematics and Evolutionary Research, 43(2): 133-138. https://doi.org/10.1111/ j.1439-0469.2004.00289.x
- SHANNON, C. E. & WEAVER, W. (1949). The mathematical theory of communication. ed.: University of Illinois Press. Urbana, Illinois, United States of America, 117 pp.
- SHARMA, B., BANIYA, S., SUBEDI, A., GYAWALI, K., PANTHEE, S., GHIMIRE, P., BIST, B. S. & BUDHA, M. (2018a). First record of dawn bat *Eonycteris spelaea* (Dobson, 1871) (Mammalia: Chiroptera: Pteropodidae) from western Nepal. *Journal of Bat Research & Conservation*, 11(1): 92-95. https://doi.org/10.14709/Barbj.11.1.2018.11
- SHARMA, B., SUBEDI, A., GYAWALI, K., GHIMIRE, P., BIST, B. S. & BANIYA, S. (2018b). Can *Pteropus giganteus* Brünnich, 1782 co-exist in a human dominated landscape? A case study in Pokhara valley, western Nepal. *Journal* of Bat Research & Conservation, 11(1). https://doi. org/10.14709/BarbJ.11.1.2018.06
- SHARMA, B. (2019). Effects of cave visitors on production of echolocation by hibernating *Hipposideros armiger* (Hodgson, 1835) in Bat cave of Pokhara, Nepal. ed.: Institute of Forestry. Pokhara, Nepal. Tribhuvan University.
- SHARMA, B., SUBEDI, A., SUBEDI, B., PANTHEE, S. & ACHARYA, P. R. (2019). First record of the Small Bamboo Bat Tylonycteris fulvida (Peters, 1872) (Mammalia: Chiroptera: Vespertilionidae) from Nepal. Journal of Threatened Taxa, 11(9): 14216-14219. https://doi. org/10.11609/jott.4502.11.9.14216-14219.
- SHRESTHA, T. K. (1997). Mammals of Nepal. ed.: R. K. printers. Kathmandu, Nepal, 247 pp.
- SIMMONS, N. B. & CIRRANELLO, A. L. (2020). Bat species of the world: a taxonomic and geographic database. https://batnames.org/
- SRINIVASULU, C., RACEY, P. A. & MISTRY, S. (2010). A key to the bats (Mammalia: Chiroptera) of South Asia. *Journal* of Threatened Taxa, 2(7): 1001-1076. https://doi. org/10.11609/JOTT.02352.1001-76

- SRINIVASULU, C., SRINIVASULU, A. & SRINIVASULU, B. (2020). Checklist of the bats of South Asia (v1.1). *Journal* of Threatened Taxa. https://threatenedtaxa.org/index. php/JoTT/checklists/bats/southasia.
- SUWAL, R. N. & VERHEUGT, W. J. M. (1995). Enumeration of mammals of Nepal. Biodiversity profile project technical publication No. 6. ed.: Department of National Parks and Wildlife Conservation, Ministry of Forest and Soil Conservation. Kathmandu, Nepal, 31 pp.
- THAPA, S. (2010). An updated checklist of valid bat species of Nepal. *Small mammal mail-bi- annual newsletter of CCINSA & RISCINSA*, 2(1): 16-17.
- THAPA, S. (2012). Altitudinal variation in bats, understanding people's perception to bats and creating bat conservation awareness in Sagarmatha (Everest) zone, Eastern Nepal. Second phase report. ed.: Rufford Small Grants Foundation, United Kingdom, 41 pp.
- THAPA, S., SUBEDI, P., SINGH, N. & PEARCH, M. (2012). The first record of *Scotozous dormer* Dobson, 1875 from Nepal with new locality records of *Pipistrellus coromandra* (Gray, 1838) and *Pipistrellus tennis* (Temminck, 1840) (Chiroptera: Vespertilionidae). *Journal of Threatened Taxa*, 4(4): 2481-2489. https://doi.org/10.11609/JoTT. 02906.2481-9
- THAPA, S. (2014). A checklist of mammals of Nepal. Journal of Threatened Taxa, 6(8): 6061-6072. https://doi.org/10.11609/JoTT.o3511.6061-72
- THAPA, S. (2018). Habitat and acoustic survey and an action plan for bats conservation in the Kathmandu Valley, Nepal. ed.: Rufford foundation. United Kingdom. https:// www.rufford.org/projects/sanjan\_thapa
- THOMAS, D. W. (1995). Hibernating bats are sensitive to nontactile disturbance. *Journal of Mammalogy*, 76(3): 940-946. https://doi.org/10.2307/1382764
- TOOMEY, R. S. (2009). Geological monitoring of caves and associated landscapes. In: Geological monitoring: boulder. ed.: Geological Society of America. Boulder, Colorado, United States of America, p.27-46. https://doi. org/10.1130/2009.monitoring(02)
- TOPAL, G. (1997). A new mouse-eared bat species, from Nepal, with statistical analyses of some other species of subgenus *Leuconoe* (Chiroptera: Vespertilionidae). *Acta Zoologica Academiae Scientiarum Hungaricae*, 43(4): 375-402.
- TUTTLE, M. D. & STEVENSON, D. E. (1978). Variation in the cave environment and its biological implications. In: National Cave Management Symposium Proceedings. ed.: Adobe Press. Albuquerque, New Mexico, United States of America, p.108-121.
- VONHOF, M. J. & BARCLAY, R. M. R. (1996). Roost-site selection and roosting ecology of forest-dwelling bats in southern British Columbia. *Canadian Journal of Zoology*, 74(10): 1797-1805. https://doi.org/10.1139/z96-200